



BEHIND THE SCENES: SERUYAN DISTRICT - 100% RSPO



A Shared Responsibility: Converting Commitments into Action

Seruyan at a Glance

Total Area: 15,211.62 Km²

34.66% Forest Cover

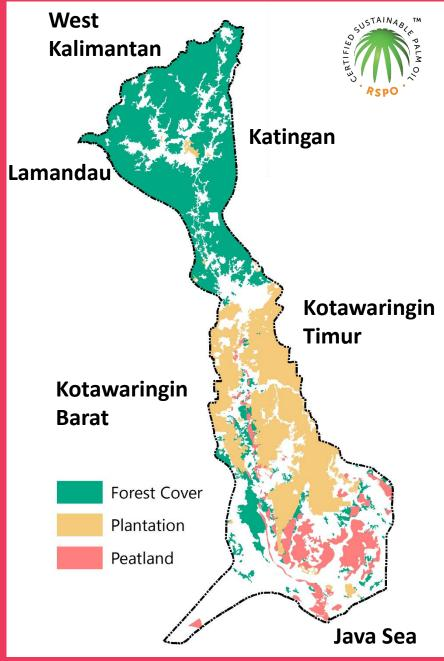
22.22% Plantation

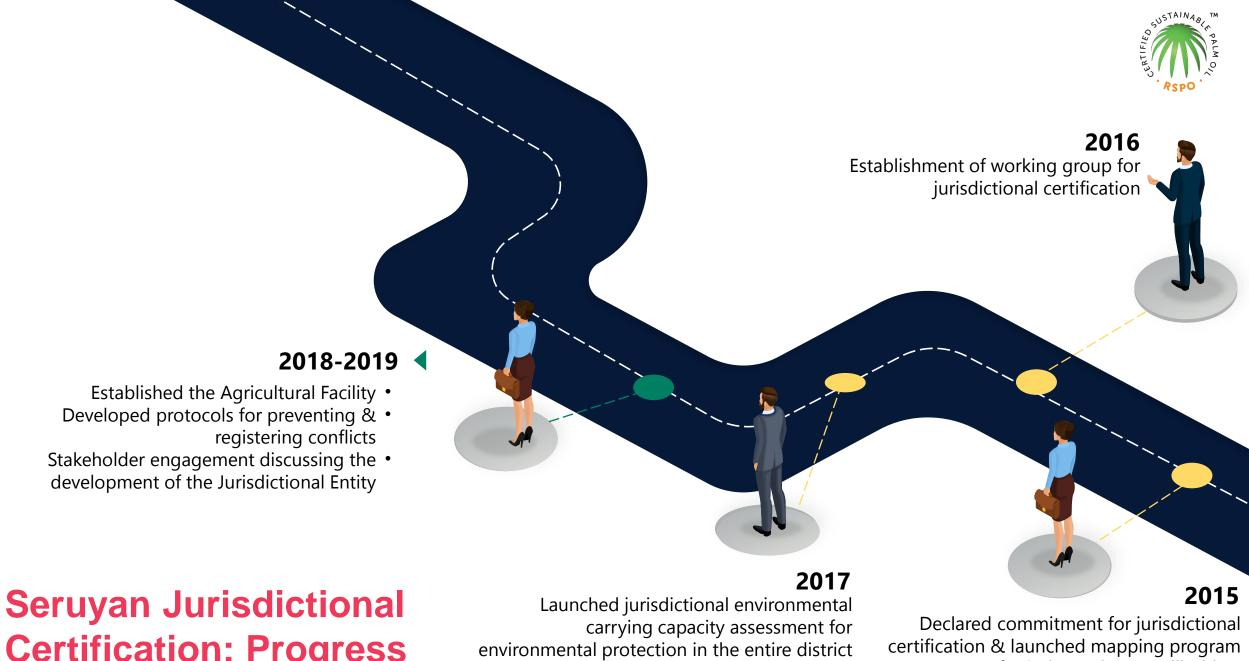
7.13% Peatland

Population: 189,000 people (2017)

7,283 of them are independent oil palm farmers

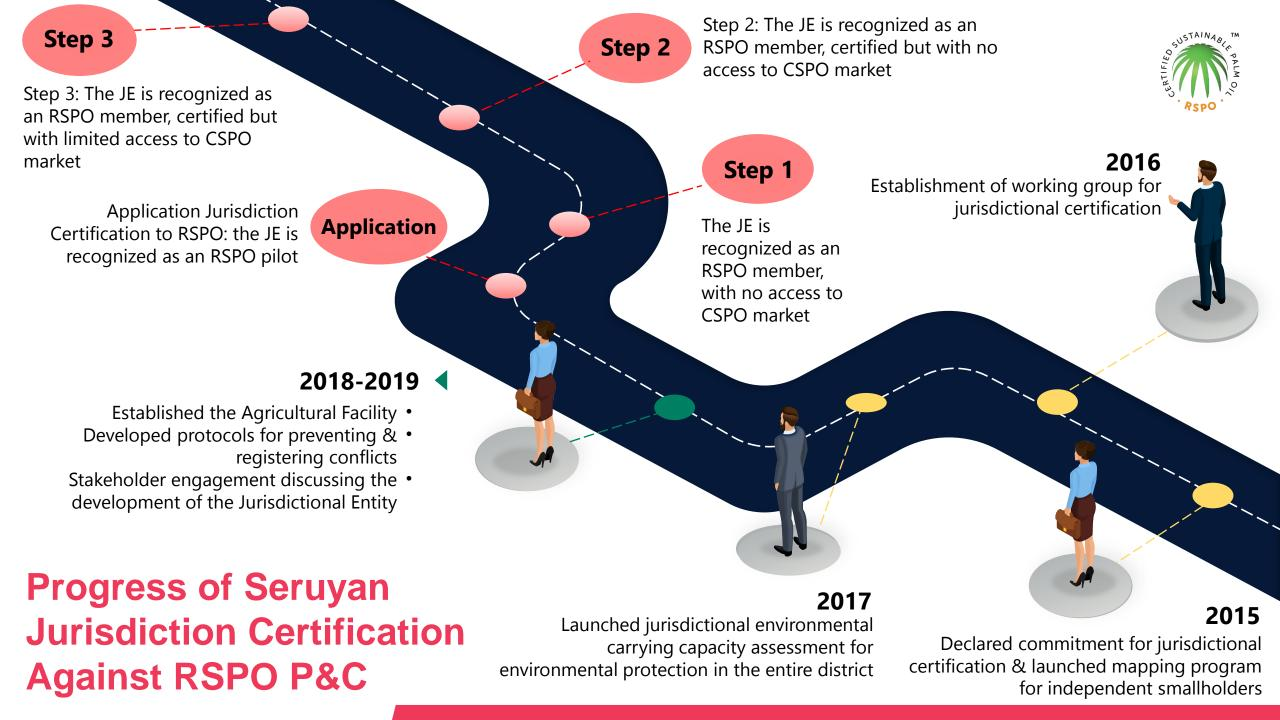






Certification: Progress

for independent smallholders



Governance Requirements





Stage 2

- Multi-stakeholder board in place
- Roadmap towards developing the governance structure formulated
- Annual progress reporting

Stage 4

Well-functioning JE governance

Stage 3

- Governance structure and procedures in place
- Financing viability and transparent accounting procedures in place
- Relation of the JE with producers defined and in place
- Annual progress reporting

Stage 1

- Multi-stakeholder board in place
- Statement of intent
- Proposal on financing & incentives
- Proposal on Jurisdiction Entity (JE)

Social Sustainability



FPIC guidelines developed and recognition of land rights

- SOP on conflict registration
- Draft regulation on FPIC in the licensing process
- ☐ Issuance regulation & formalization of the above procedures

FPIC procedures and guidelines are in place and implemented

- Web-based monitoring system for implementation
- □ Conflict mediation

STAGE 4

STAGE 3

Proposal to develop **FPIC** procedures and recognition of land rights

STAGE 1

STAGE 2

Environmental Sustainability



STAGE 1

Proposal to develop spatial planning formulated

Indicative SEIA
Indicative HCV and
HCS mapping

STAGE 2

- Proposal to develop spatial planning conducted
- ✓ Indicative SEIA
- Indicative HCV and HCS mapping
- New Planting Procedures as per RSPO requirements agreed

STAGE 3

- Spatial planning is in place
- SEIA procedures and guidelines
- □ HCV and HCS mapping and implementation procedures are in place
- New Planting Procedures as per RSPO requirements being implemented

STAGE 4

Full Implementation

2019 2020 2021 2022

Mapping of Producers

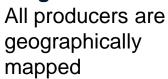


Stage 1

Proposal to map all producers formulated.



Stage 2





Stage 3

Proof of compliance for relevant producers

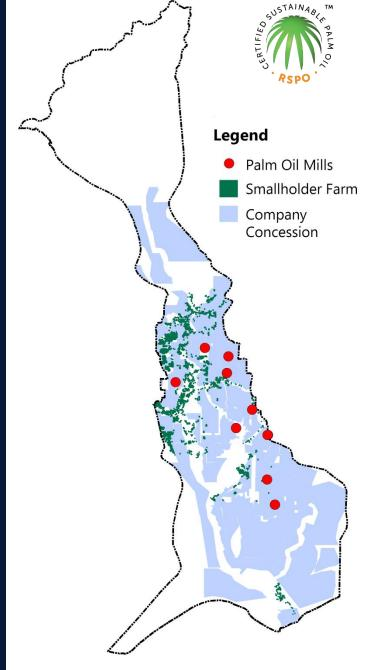


Sta

Stage 4Full implementation

Total Area of Smallholders Mapped and Percentage of Plantations Mapped in Seruyan







LESSONS LEARNED



INVOLVEMENT OF ALL STAKEHOLDERS

Inviting those with financial and technical resources to support the initiative



APPRECIATION FOR PROGRESS

Incentives should be provided for progress to compensate for upfront costs



POSITIVE MARKET SIGNAL

Guarantee of 100% uptake of the credits generated



Thank You







